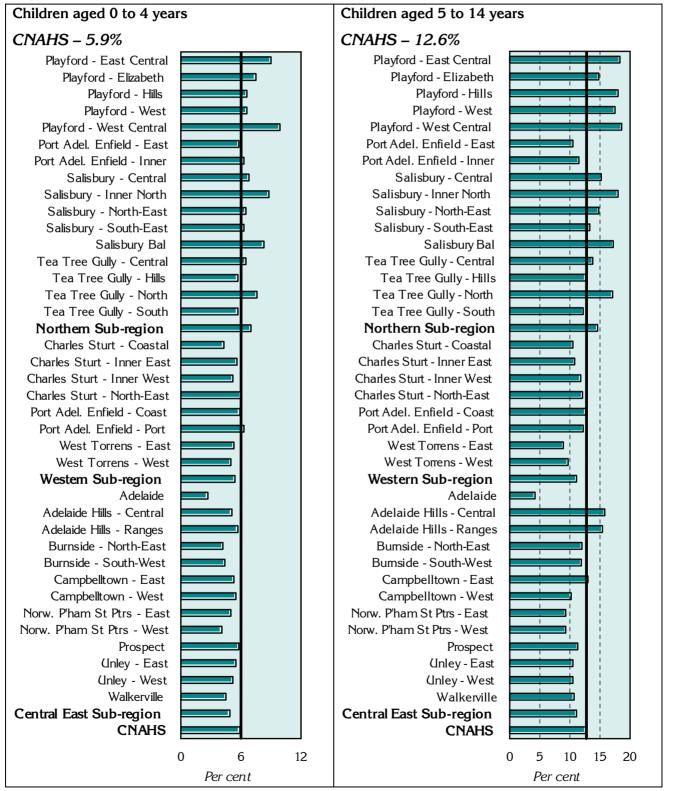
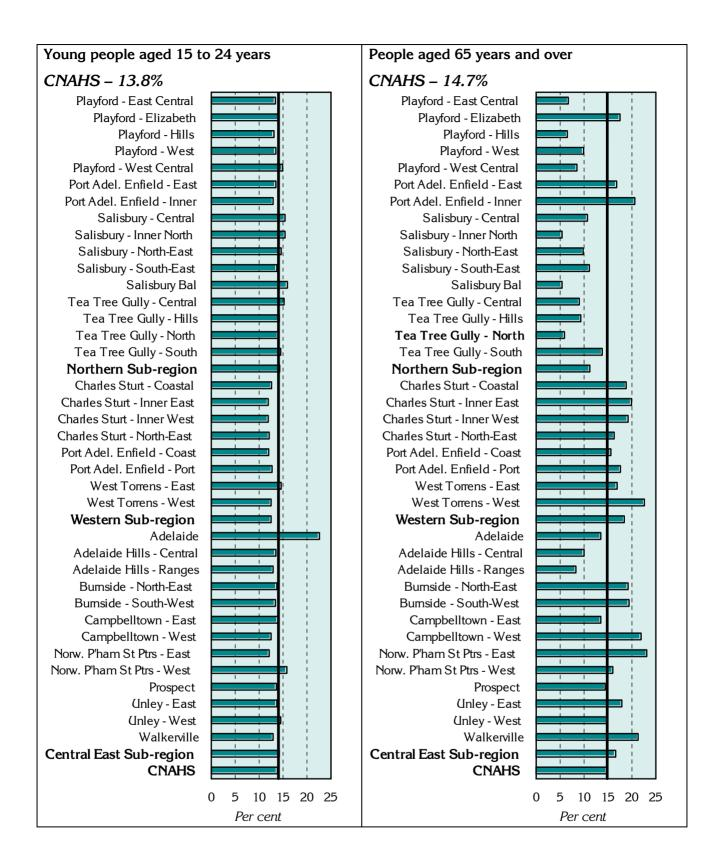
PROFILE OF NEIGHBOURHOOD AREAS, BY INDICATOR

The following charts (Figure 6) show the proportion, rate or ratio for each of the indicators for each SLA in CNAHS. Refer to the next section for more detailed information on each indicator.

Figure 6: Profile of neighbourhood areas, by indicator, CNAHS, 2001

Demography and socioeconomic status





Total Fertility Rate

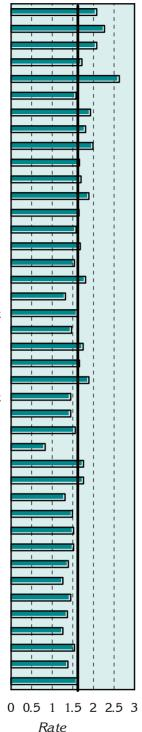
CNAHS - 1.61

Playford - East Central Playford - Elizabeth Playford - Hills Playford - West Playford - West Central Port Adel. Enfield - East Port Adel. Enfield - Inner Salisbury - Central Salisbury - Inner North Salisbury - North-East Salisbury - South-East Salisbury Bal Tea Tree Gully - Central Tea Tree Gully - Hills Tea Tree Gully - North Tea Tree Gully - South Northern Sub-region Charles Sturt - Coastal Charles Sturt - Inner East Charles Sturt - Inner West Charles Sturt - North-East Port Adel. Enfield - Coast Port Adel. Enfield - Port West Torrens - East West Torrens - West Western Sub-region Adelaide Adelaide Hills - Central Adelaide Hills - Ranges Burnside - North-East Burnside - South-West Campbelltown - East Campbelltown - West Norw. P'ham St Ptrs - East Norw. P'ham St Ptrs - West Prospect Unley - East Unley - West

Walkerville

CNAHS

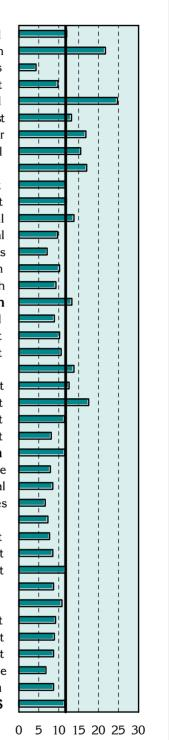
Central East Sub-region



Single parent families

CNAHS - 11.5%

Playford - East Central Playford - Elizabeth Playford - Hills Playford - West Playford - West Central Port Adel. Enfield - East Port Adel. Enfield - Inner Salisbury - Central Salisbury - Inner North Salisbury - North-East Salisbury - South-East Salisbury Bal Tea Tree Gully - Central Tea Tree Gully - Hills Tea Tree Gully - North Tea Tree Gully - South Northern Sub-region Charles Sturt - Coastal Charles Sturt - Inner East Charles Sturt - Inner West Charles Sturt - North-East Port Adel. Enfield - Coast Port Adel, Enfield - Port West Torrens - East West Torrens - West Western Sub-region Adelaide Adelaide Hills - Central Adelaide Hills - Ranges Burnside - North-East Burnside - South-West Campbelltown - East Campbelltown - West Norw. P'ham St Ptrs - East Norw. P'ham St Ptrs - West Prospect Unley - East Unley - West Walkerville **Central East Sub-region** CNAHS



Per cent

Low income families

CNAHS - 23.1%

Playford - East Central Playford - Elizabeth Playford - Hills Playford - West Playford - West Central Port Adel. Enfield - East Port Adel. Enfield - Inner Salisbury - Central Salisbury - Inner North Salisbury - North-East Salisbury - South-East Salisbury Bal Tea Tree Gully - Central Tea Tree Gully - Hills Tea Tree Gully - North Tea Tree Gully - South Northern Sub-region Charles Sturt - Coastal Charles Sturt - Inner East Charles Sturt - Inner West Charles Sturt - North-East Port Adel. Enfield - Coast Port Adel. Enfield - Port West Torrens - East West Torrens - West Western Sub-region Adelaide Adelaide Hills - Central Adelaide Hills - Ranges Burnside - North-East Burnside - South-West Campbelltown - East Campbelltown - West Norw. P'ham St Ptrs - East Norw. P'ham St Ptrs - West Prospect Unley - East Unley - West Walkerville **Central East Sub-region**

CNAHS

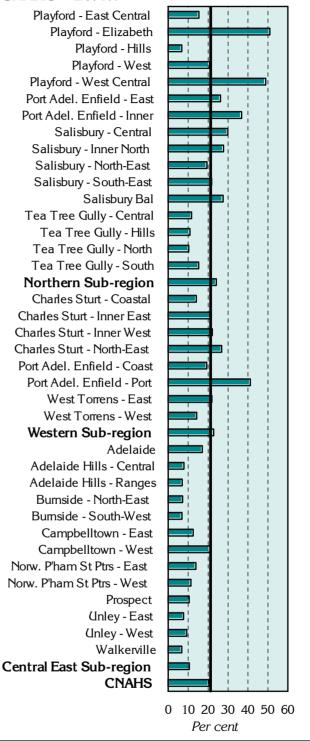
0

10 20 30 40 50

Per cent

Jobless families

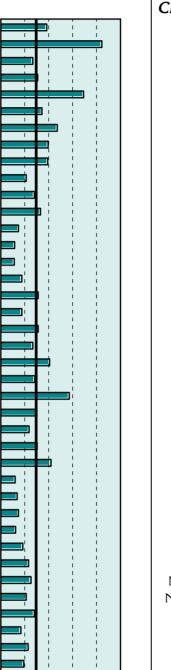
CNAHS - 20.4%



Unemployment

CNAHS - 6.9%

Playford - East Central Playford - Elizabeth Playford - Hills Playford - West Playford - West Central Port Adel. Enfield - East Port Adel. Enfield - Inner Salisbury - Central Salisbury - Inner North Salisbury - North-East Salisbury - South-East Salisbury Bal Tea Tree Gully - Central Tea Tree Gully - Hills Tea Tree Gully - North Tea Tree Gully - South Northern Sub-region Charles Sturt - Coastal Charles Sturt - Inner East Charles Sturt - Inner West Charles Sturt - North-East Port Adel. Enfield - Coast Port Adel. Enfield - Port West Torrens - East West Torrens - West Western Sub-region Adelaide Adelaide Hills - Central Adelaide Hills - Ranges Burnside - North-East Burnside - South-West Campbelltown - East Campbelltown - West Norw. P'ham St Ptrs - East Norw. P'ham St Ptrs - West Prospect Unley - East Unley - West Walkerville **Central East Sub-region CNAHS** 0



5

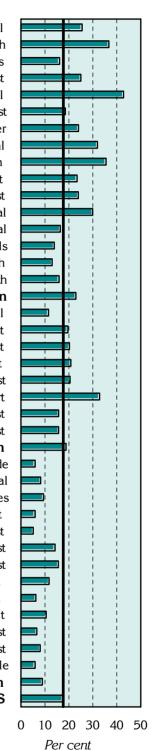
Per cent

10 15 20 25

Unskilled and semi-skilled workers

CNAHS - 17.4%

Playford - East Central Playford - Elizabeth Playford - Hills Playford - West Playford - West Central Port Adel. Enfield - East Port Adel. Enfield - Inner Salisbury - Central Salisbury - Inner North Salisbury - North-East Salisbury - South-East Salisbury Bal Tea Tree Gully - Central Tea Tree Gully - Hills Tea Tree Gully - North Tea Tree Gully - South Northern Sub-region Charles Sturt - Coastal Charles Sturt - Inner East Charles Sturt - Inner West Charles Sturt - North-East Port Adel. Enfield - Coast Port Adel, Enfield - Port West Torrens - East West Torrens - West Western Sub-region Adelaide Adelaide Hills - Central Adelaide Hills - Ranges Burnside - North-East Bumside - South-West Campbelltown - East Campbelltown - West Norw. P'ham St Ptrs - East Norw. P'ham St Ptrs - West Prospect Unley - East Unley - West Walkerville Central East Sub-region CNAHS



Female labour force participation

CNAHS - 65.8%

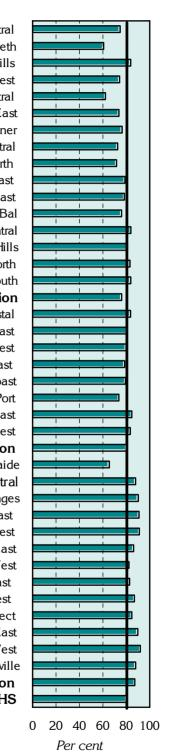
Playford - East Central Playford - Elizabeth Playford - Hills Playford - West Playford - West Central Port Adel, Enfield - East Port Adel. Enfield - Inner Salisbury - Central Salisbury - Inner North Salisbury - North-East Salisbury - South-East Salisbury Bal Tea Tree Gully - Central Tea Tree Gully - Hills Tea Tree Gully - North Tea Tree Gully - South Northern Sub-region Charles Sturt - Coastal Charles Sturt - Inner East Charles Sturt - Inner West Charles Sturt - North-East Port Adel. Enfield - Coast Port Adel. Enfield - Port West Torrens - East West Torrens - West Western Sub-region Adelaide Adelaide Hills - Central Adelaide Hills - Ranges Burnside - North-East Burnside - South-West Campbelltown - East Campbelltown - West Norw. P'ham St Ptrs - East Norw. P'ham St Ptrs - West Prospect Unley - East Unley - West Walkerville **Central East Sub-region CNAHS**

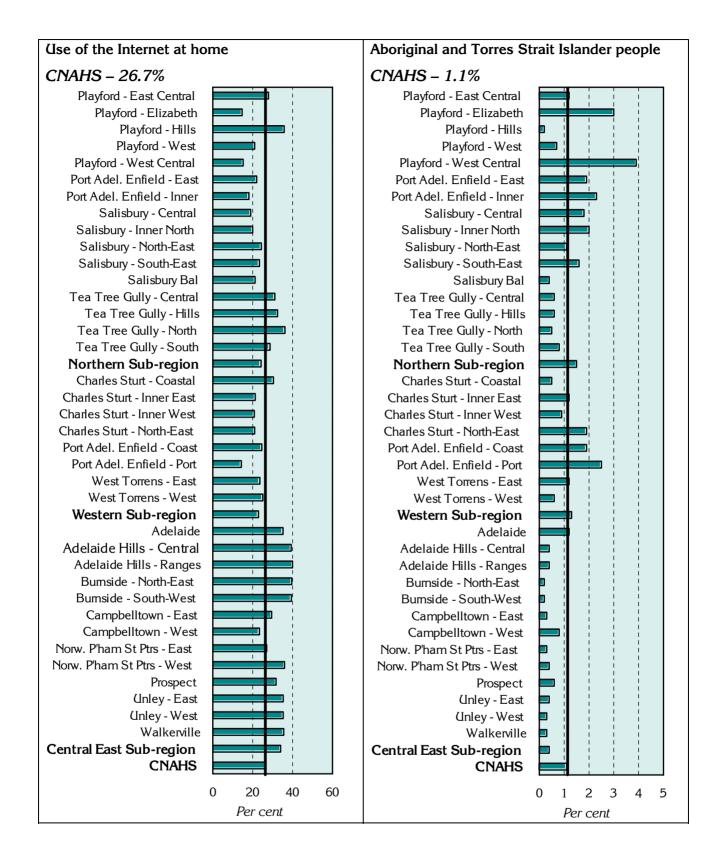


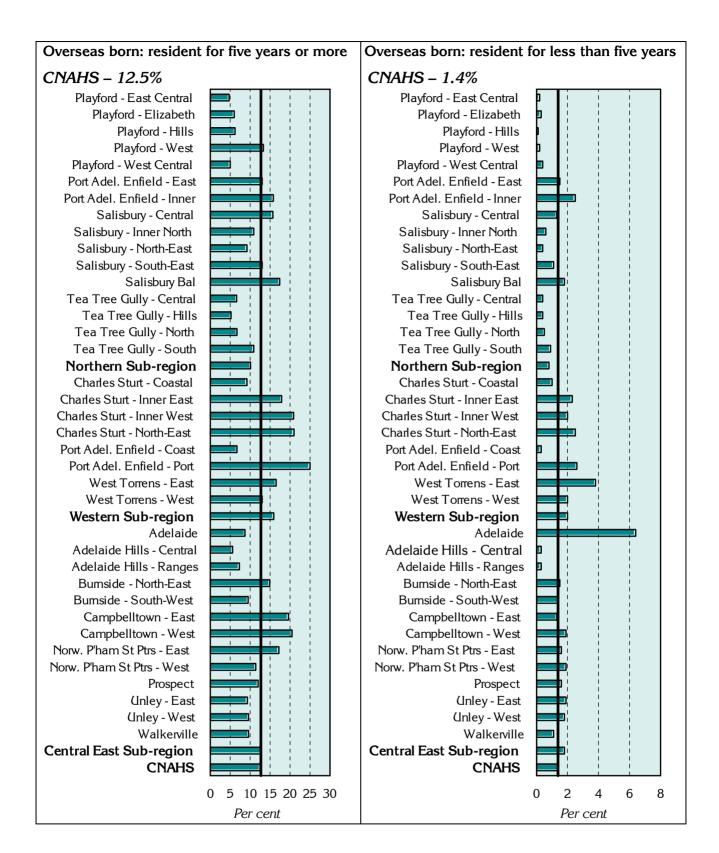
Secondary education participation at age 16 years

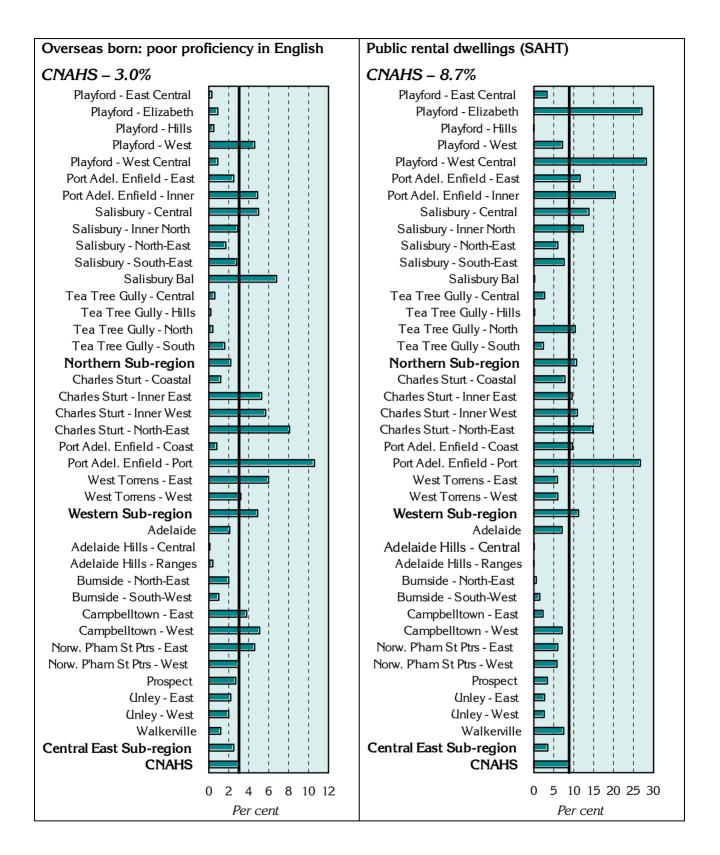
CNAHS - 80.1%

Playford - East Central Playford - Elizabeth Playford - Hills Playford - West Playford - West Central Port Adel. Enfield - East Port Adel, Enfield - Inner Salisbury - Central Salisbury - Inner North Salisbury - North-East Salisbury - South-East Salisbury Bal Tea Tree Gully - Central Tea Tree Gully - Hills Tea Tree Gully - North Tea Tree Gully - South Northern Sub-region Charles Sturt - Coastal Charles Sturt - Inner East Charles Sturt - Inner West Charles Sturt - North-East Port Adel. Enfield - Coast Port Adel, Enfield - Port West Torrens - East West Torrens - West Western Sub-region Adelaide Adelaide Hills - Central Adelaide Hills - Ranges Burnside - North-East Burnside - South-West Campbelltown - East Campbelltown - West Norw. P'ham St Ptrs - East Norw. P'ham St Ptrs - West Prospect Unley - East Unley - West Walkerville **Central East Sub-region** CNAHS










Rent assistance

CNAHS - 12.3%

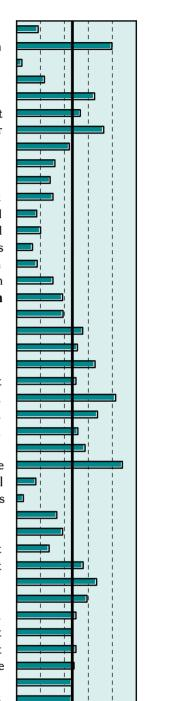
Playford - East Central Playford - Elizabeth Playford - Hills Playford - West Playford - West Central Port Adel. Enfield - East Port Adel. Enfield - Inner Salisbury - Central Salisbury - Inner North Salisbury - North-East Salisbury - South-East Salisbury Bal Tea Tree Gully - Central Tea Tree Gully - Hills Tea Tree Gully - North Tea Tree Gully - South Northern Sub-region Charles Sturt - Coastal Charles Sturt - Inner East Charles Sturt - Inner West Charles Sturt - North-East Port Adel. Enfield - Coast Port Adel, Enfield - Port West Torrens - East West Torrens - West Western Sub-region Adelaide Adelaide Hills - Central Adelaide Hills - Ranges Burnside - North-East Burnside - South-West Campbelltown - East Campbelltown - West Norw. P'ham St Ptrs - East Norw. P'ham St Ptrs - West Prospect Unley - East Unley - West Walkerville **Central East Sub-region CNAHS**



Dwellings without a motor vehicle

CNAHS - 11.6%

Playford - East Central Playford - Elizabeth Playford - Hills Playford - West Playford - West Central Port Adel. Enfield - East Port Adel. Enfield - Inner Salisbury - Central Salisbury - Inner North Salisbury - North-East Salisbury - South-East Salisbury Bal Tea Tree Gully - Central Tea Tree Gully - Hills Tea Tree Gully - North Tea Tree Gully - South Northern Sub-region Charles Sturt - Coastal Charles Sturt - Inner East Charles Sturt - Inner West Charles Sturt - North-East Port Adel. Enfield - Coast Port Adel, Enfield - Port West Torrens - East West Torrens - West Western Sub-region Adelaide Adelaide Hills - Central Adelaide Hills - Ranges Burnside - North-East Burnside - South-West Campbelltown - East Campbelltown - West Norw. P'ham St Ptrs - East Norw. P'ham St Ptrs - West Prospect Unley - East Unley - West Walkerville **Central East Sub-region** CNAHS 0



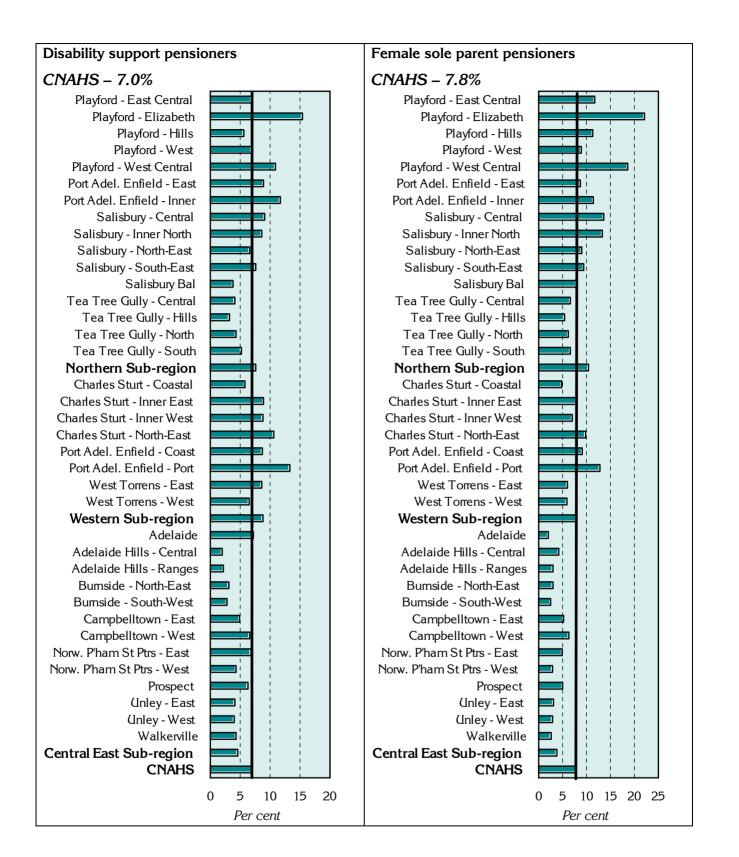
5 10 15 20 25

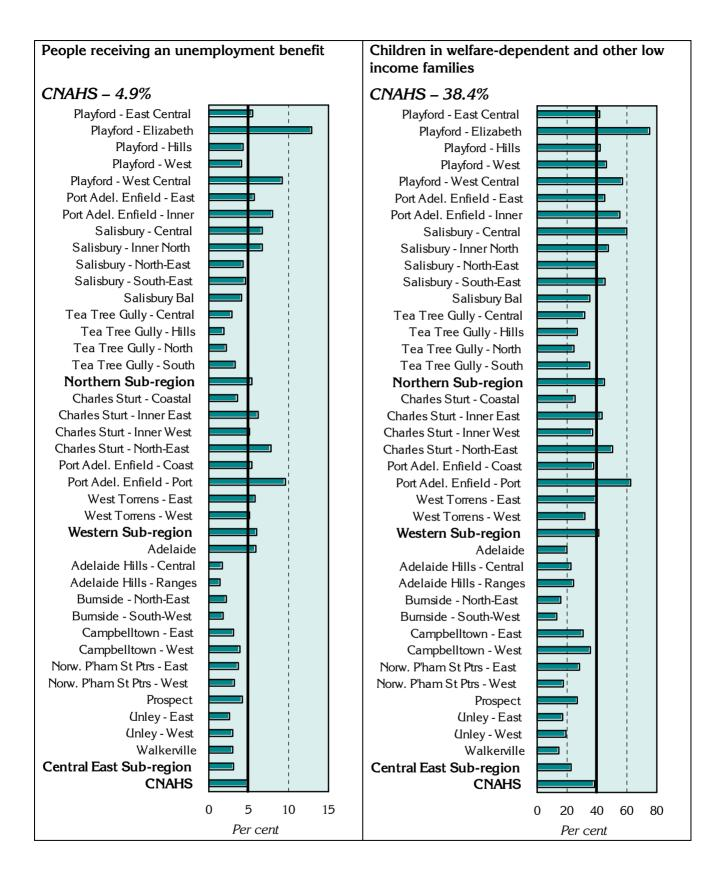
Per cent

The summary measure of disadvantage shown here is the Index of Relative Socio-Economic Disadvantage – it is based on a score of 1000 for South Australia. The lower the index numbers the greater the disadvantage of the area, relative to South Australia as a whole.

Income support

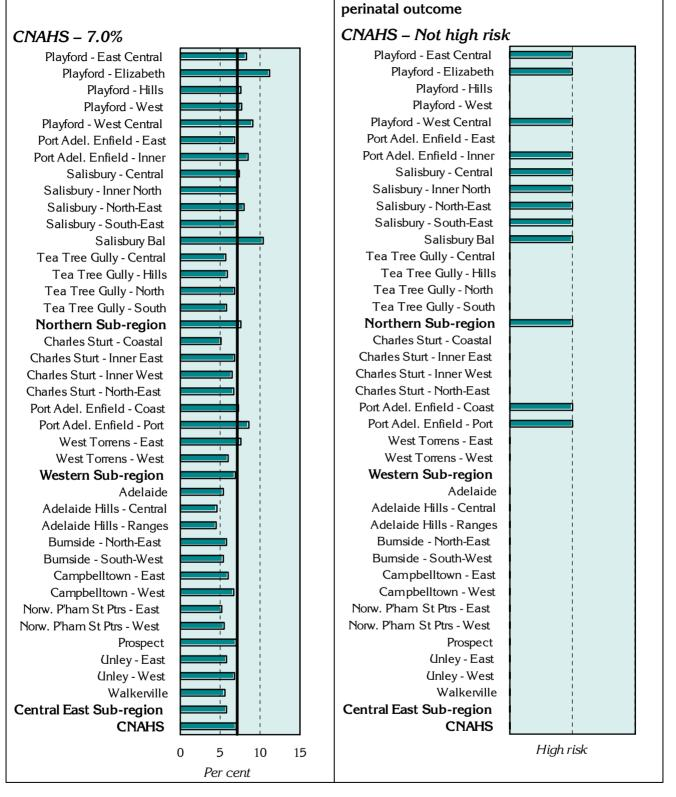
Summary measure of disadvantage: index Age pensioners numbers below 1000 show greater disadvantage **CNAHS - 996 CNAHS - 71.3%** Playford - East Central Playford - East Central Playford - Elizabeth Playford - Elizabeth Playford - Hills Playford - Hills Playford - West Playford - West Playford - West Central Playford - West Central Port Adel. Enfield - East Port Adel, Enfield - East Port Adel. Enfield - Inner Port Adel. Enfield - Inner Salisbury - Central Salisbury - Central Salisbury - Inner North Salisbury - Inner North Salisbury - North-East Salisbury - North-East Salisbury - South-East Salisbury - South-East Salisbury Bal Salisbury Bal Tea Tree Gully - Central Tea Tree Gully - Central Tea Tree Gully - Hills Tea Tree Gully - Hills Tea Tree Gully - North Tea Tree Gully - North Tea Tree Gully - South Tea Tree Gully - South Northern Sub-region Northern Sub-region Charles Sturt - Coastal Charles Sturt - Coastal Charles Sturt - Inner East Charles Sturt - Inner East Charles Sturt - Inner West Charles Sturt - Inner West Charles Sturt - North-East Charles Sturt - North-East Port Adel. Enfield - Coast Port Adel. Enfield - Coast Port Adel. Enfield - Port Port Adel. Enfield - Port West Torrens - East West Torrens - East West Torrens - West West Torrens - West Western Sub-region Western Sub-region Adelaide Adelaide Adelaide Hills - Central Adelaide Hills - Central Adelaide Hills - Ranges Adelaide Hills - Ranges Burnside - North-East Burnside - North-East Burnside - South-West Burnside - South-West Campbelltown - East Campbelltown - East Campbelltown - West Campbelltown - West Norw. P'ham St Ptrs - East Norw. P'ham St Ptrs - East Norw. P'ham St Ptrs - West Norw. P'ham St Ptrs - West Prospect Prospect Unley - East Unley - East Unley - West Unley - West Walkerville Walkerville **Central East Sub-region** Central East Sub-region CNAHS CNAHS 0 500 1.000 0 30 60 90 120 Index score Per cent



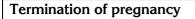


Health status and risk factors



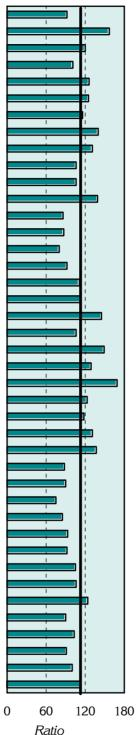


Pregnancy outcomes: high risk of poor



CNAHS - 113 (SR)

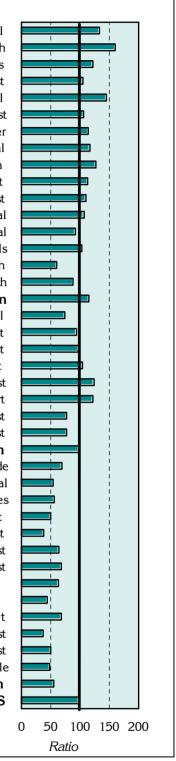
Playford - East Central Playford - Elizabeth Playford - Hills Playford - West Playford - West Central Port Adel. Enfield - East Port Adel. Enfield - Inner Salisbury - Central Salisbury - Inner North Salisbury - North-East Salisbury - South-East Salisbury Bal Tea Tree Gully - Central Tea Tree Gully - Hills Tea Tree Gully - North Tea Tree Gully - South Northern Sub-region Charles Sturt - Coastal Charles Sturt - Inner East Charles Sturt - Inner West Charles Sturt - North-East Port Adel. Enfield - Coast Port Adel. Enfield - Port West Torrens - East West Torrens - West Western Sub-region Adelaide Adelaide Hills - Central Adelaide Hills - Ranges Burnside - North-East Burnside - South-West Campbelltown - East Campbelltown - West Norw. P'ham St Ptrs - East Norw. P'ham St Ptrs - West Prospect Unley - East Unley - West Walkerville Central East Sub-region CNAHS



Women smoking during pregnancy

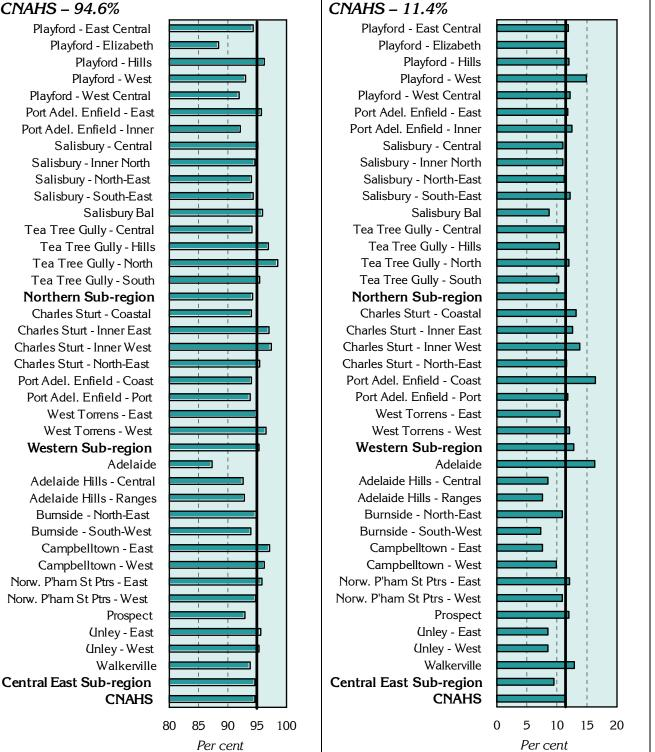
CNAHS - 98 (SR)

Playford - East Central Playford - Elizabeth Playford - Hills Playford - West Playford - West Central Port Adel. Enfield - East Port Adel. Enfield - Inner Salisbury - Central Salisbury - Inner North Salisbury - North-East Salisbury - South-East Salisbury Bal Tea Tree Gully - Central Tea Tree Gully - Hills Tea Tree Gully - North Tea Tree Gully - South Northern Sub-region Charles Sturt - Coastal Charles Sturt - Inner East Charles Sturt - Inner West Charles Sturt - North-East Port Adel. Enfield - Coast Port Adel. Enfield - Port West Torrens - East West Torrens - West Western Sub-region Adelaide Adelaide Hills - Central Adelaide Hills - Ranges Burnside - North-East Burnside - South-West Campbelltown - East Campbelltown - West Norw. P'ham St Ptrs - East Norw. P'ham St Ptrs - West Prospect Unley - East Unley - West Walkerville **Central East Sub-region** CNAHS



Immunisation status at one year

CNAHS – 94.6%

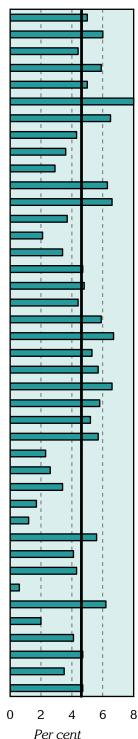


Overweight (not obese) four year old boys

Obese four year old boys

CNAHS - 4.7%

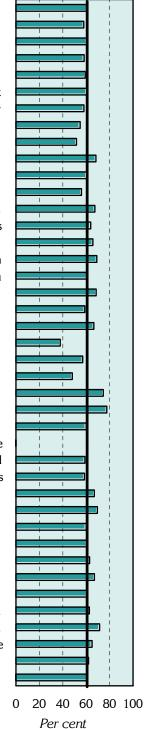
Playford - East Central Playford - Elizabeth Playford - Hills Playford - West Playford - West Central Port Adel. Enfield - East Port Adel. Enfield - Inner Salisbury - Central Salisbury - Inner North Salisbury - North-East Salisbury - South-East Salisbury Bal Tea Tree Gully - Central Tea Tree Gully - Hills Tea Tree Gully - North Tea Tree Gully - South Northern Sub-region Charles Sturt - Coastal Charles Sturt - Inner East Charles Sturt - Inner West Charles Sturt - North-East Port Adel. Enfield - Coast Port Adel. Enfield - Port West Torrens - East West Torrens - West Western Sub-region Adelaide Adelaide Hills - Central Adelaide Hills - Ranges Burnside - North-East Burnside - South-West Campbelltown - East Campbelltown - West Norw. P'ham St Ptrs - East Norw. P'ham St Ptrs - West Prospect Unley - East Unley - West Walkerville **Central East Sub-region** CNAHS

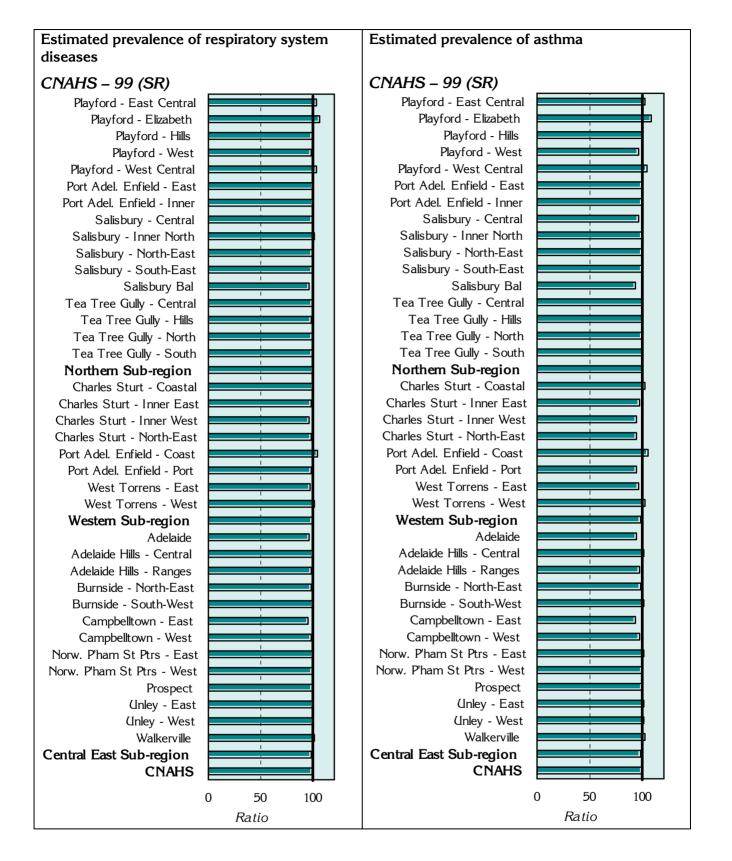


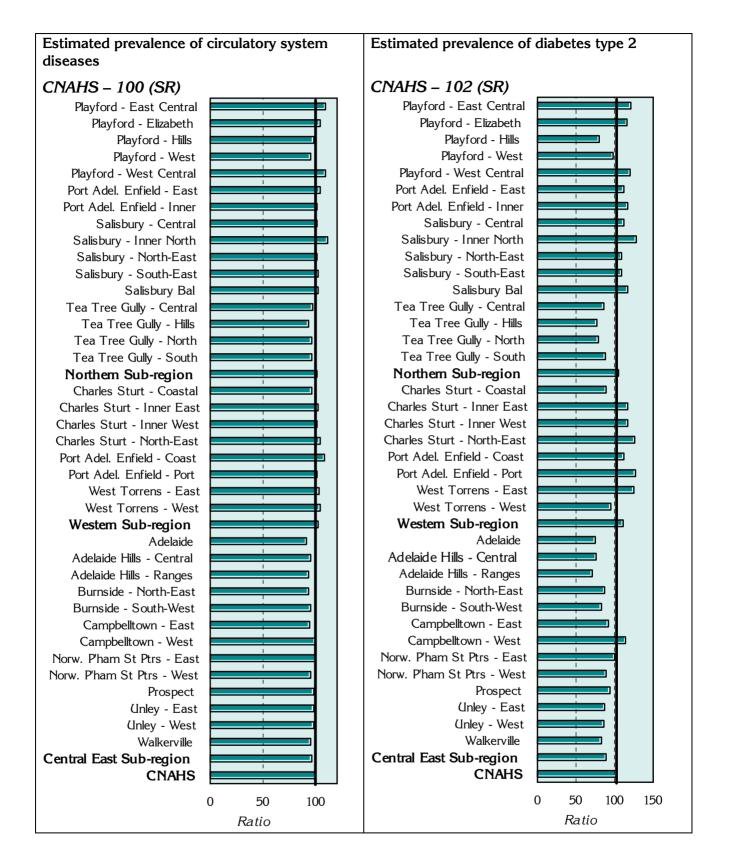
Twelve year olds with no decayed, missing or filled teeth

CNAHS - 60.9%

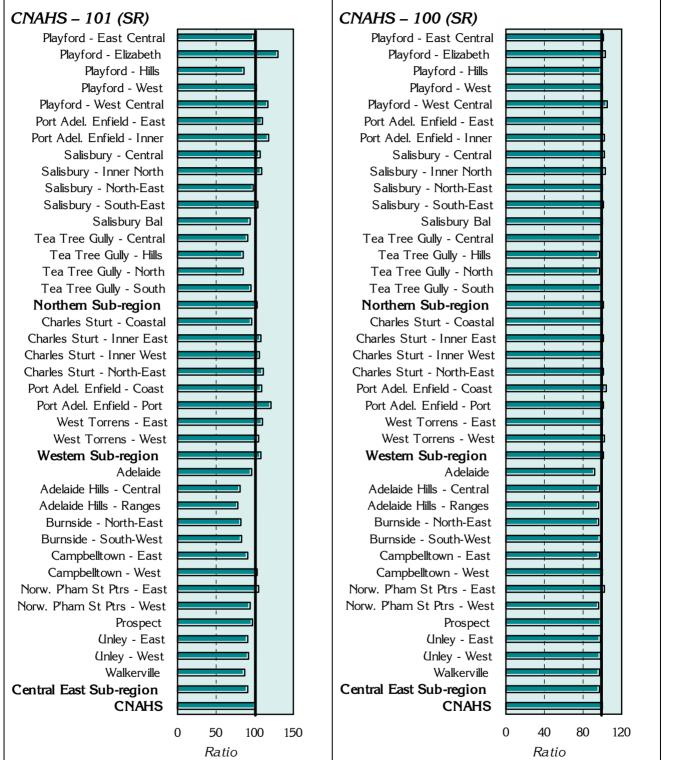
Playford - East Central Playford - Elizabeth Playford - Hills Playford - West Playford - West Central Port Adel. Enfield - East Port Adel. Enfield - Inner Salisbury - Central Salisbury - Inner North Salisbury - North-East Salisbury - South-East Salisbury Bal Tea Tree Gully - Central Tea Tree Gully - Hills Tea Tree Gully - North Tea Tree Gully - South Northern Sub-region Charles Sturt - Coastal Charles Sturt - Inner East Charles Sturt - Inner West Charles Sturt - North-East Port Adel. Enfield - Coast Port Adel. Enfield - Port West Torrens - East West Torrens - West Western Sub-region Adelaide Adelaide Hills - Central Adelaide Hills - Ranges Bumside - North-East Burnside - South-West Campbelltown - East Campbelltown - West Norw. P'ham St Ptrs - East Norw. P'ham St Ptrs - West Prospect Unley - East Unley - West Walkerville **Central East Sub-region** CNAHS





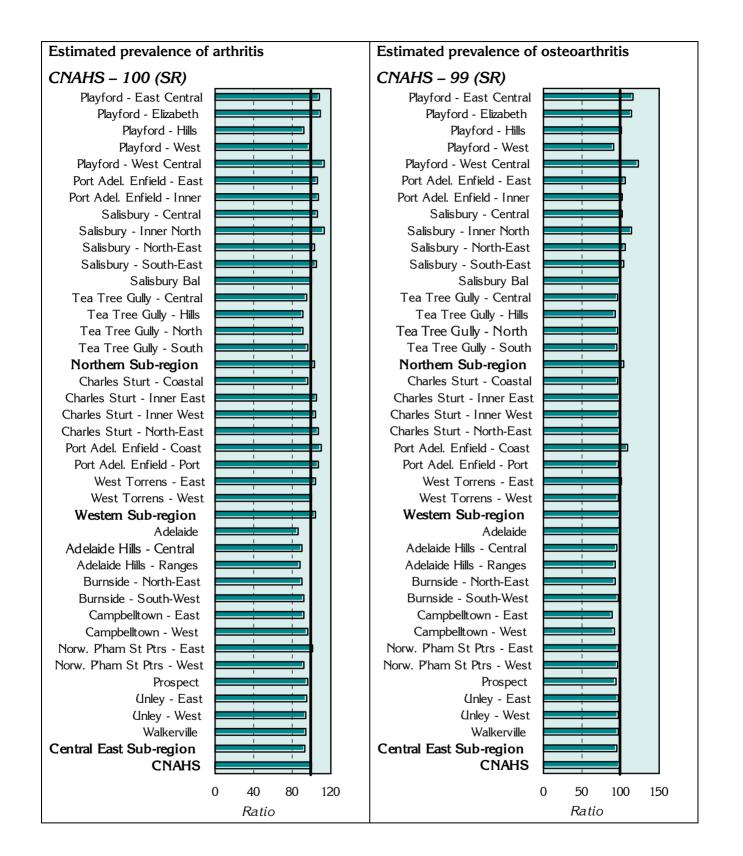


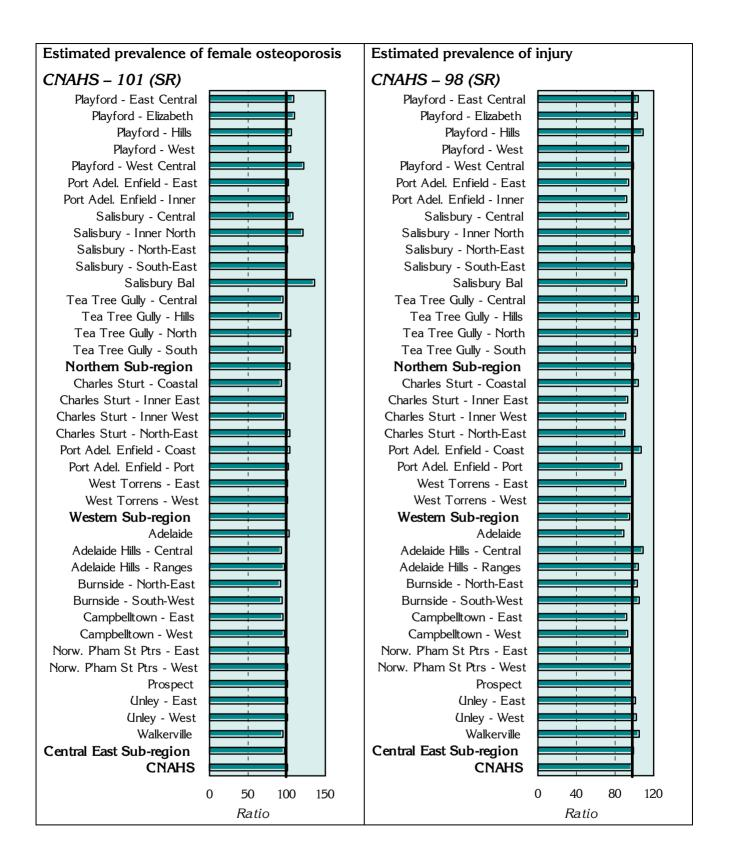
Estimated prevalence of mental and behavioural disorders

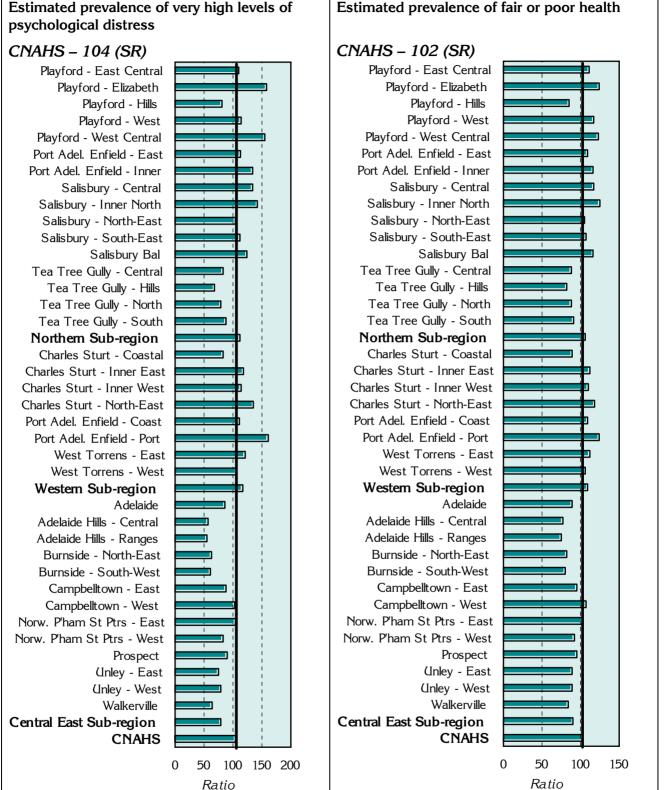


Estimated prevalence of musculoskeletal

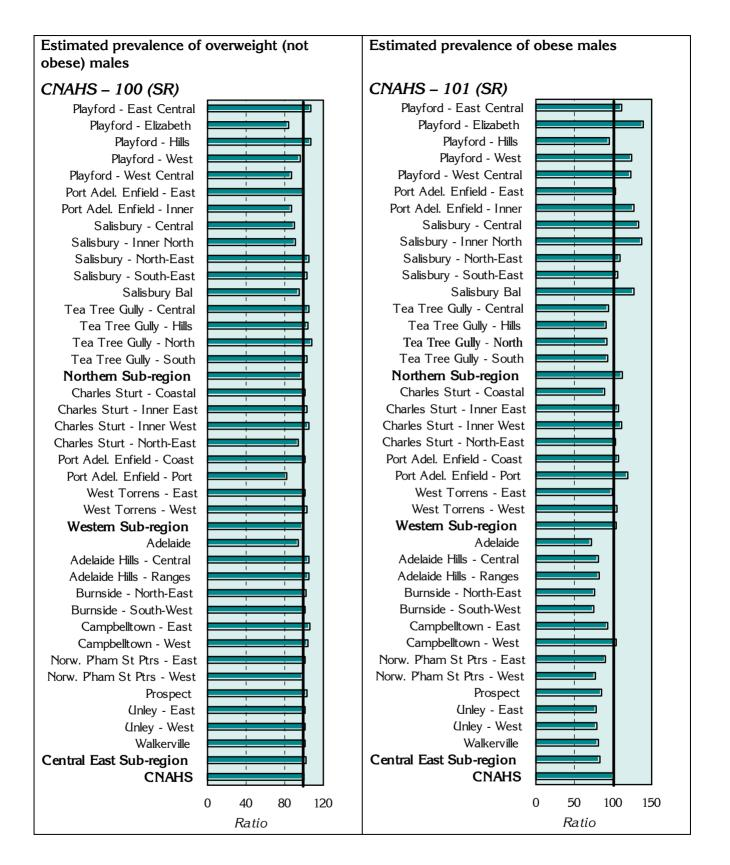
system diseases

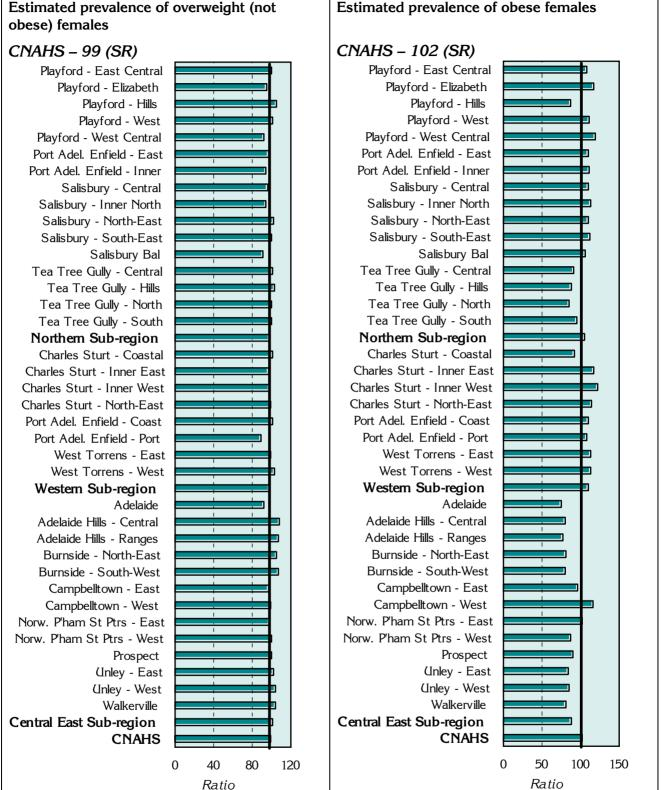


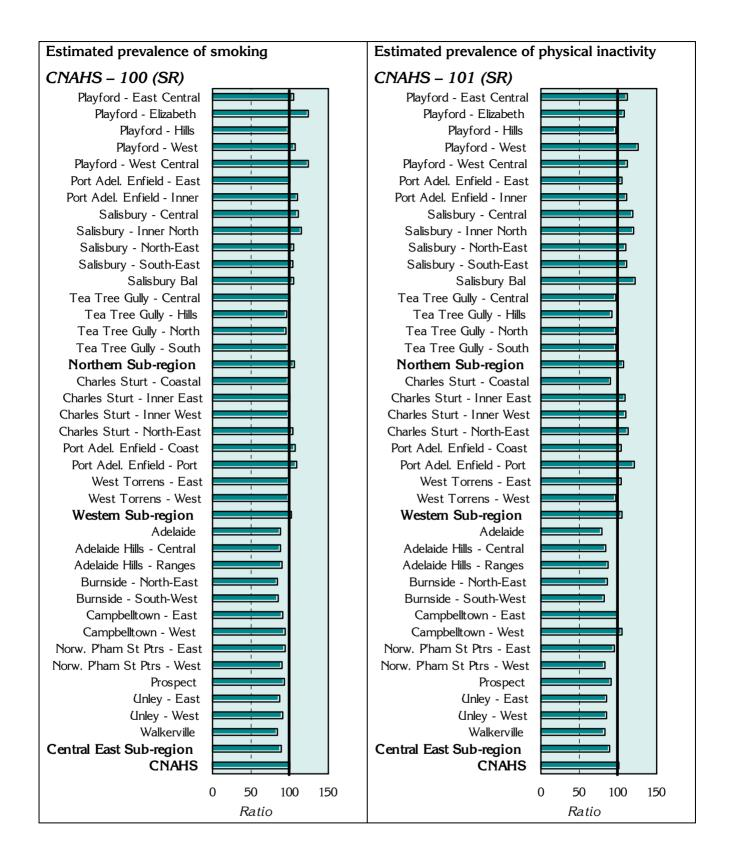


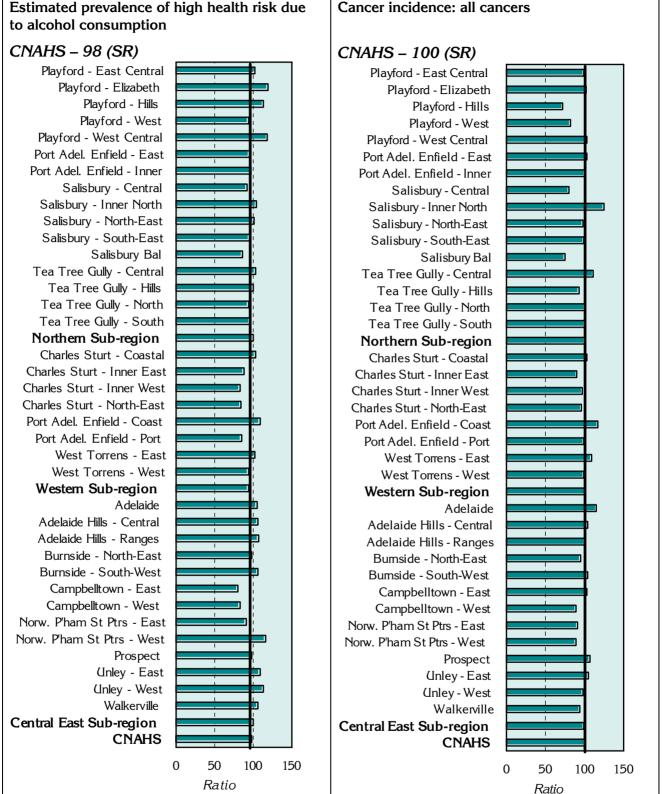


Estimated prevalence of very high levels of

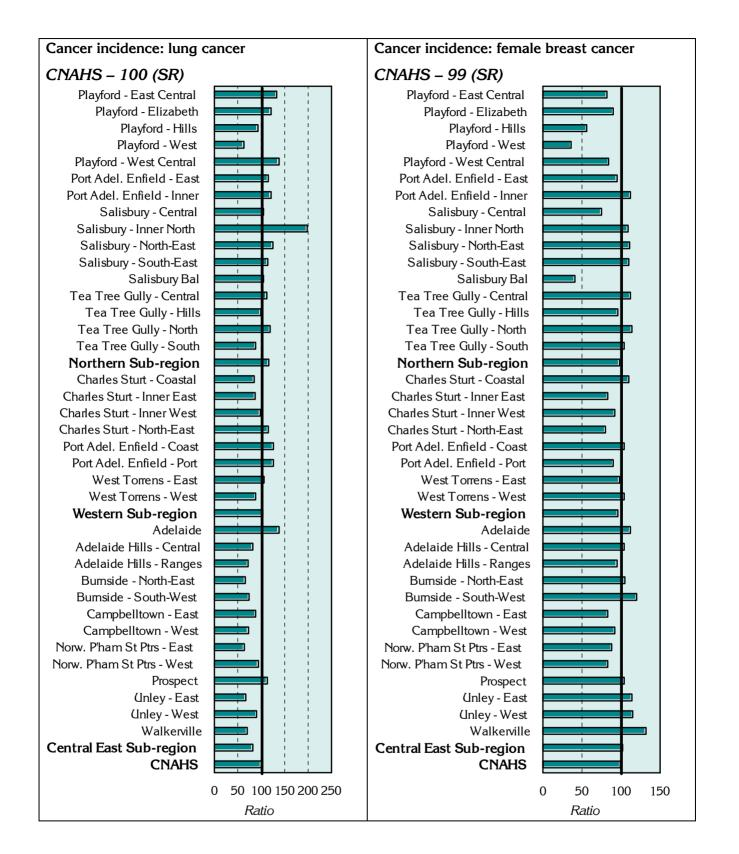








Estimated prevalence of high health risk due



Playford - East Central Playford - East Central Playford - Elizabeth Playford - Elizabeth Playford - Hills Playford - Hills Playford - West Playford - West Playford - West Central Playford - West Central Port Adel. Enfield - East Port Adel. Enfield - East Port Adel. Enfield - Inner Port Adel. Enfield - Inner Salisbury - Central Salisbury - Central Salisbury - Inner North Salisbury - Inner North Salisbury - North-East Salisbury - North-East Salisbury - South-East Salisbury - South-East Salisbury Bal Salisbury Bal Tea Tree Gully - Central Tea Tree Gully - Central Tea Tree Gully - Hills Tea Tree Gully - Hills Tea Tree Gully - North Tea Tree Gully - North Tea Tree Gully - South Tea Tree Gully - South Northern Sub-region Northern Sub-region Charles Sturt - Coastal Charles Sturt - Coastal Charles Sturt - Inner East Charles Sturt - Inner East Charles Sturt - Inner West Charles Sturt - Inner West Charles Sturt - North-East Charles Sturt - North-East Port Adel. Enfield - Coast Port Adel, Enfield - Coast Port Adel. Enfield - Port Port Adel. Enfield - Port West Torrens - East West Torrens - East West Torrens - West West Torrens - West Western Sub-region Western Sub-region Adelaide Adelaide Adelaide Hills - Central Adelaide Hills - Central Adelaide Hills - Ranges Adelaide Hills - Ranges Burnside - North-East Burnside - North-East Burnside - South-West Burnside - South-West Campbelltown - East Campbelltown - East Campbelltown - West Campbelltown - West Norw. P'ham St Ptrs - East Norw. P'ham St Ptrs - East Norw. P'ham St Ptrs - West

Premature mortality: infant deaths

CNAHS – 4.5 per 1,000 live births

Prospect

CNAHS

4

Rate

6 8 10 12

0 2

Unley - East

Unley - West Walkerville

Central East Sub-region

Norw. P'ham St Ptrs - West Prospect (Inley - East (Inley - West Walkerville Central East Sub-region CNAHS

Cancer incidence: prostate cancer

CNAHS - 100 (SR)

50 100 150 200 *Ratio*

Premature death: males

CNAHS - 98 (SR)

Playford - East Central Playford - Elizabeth Playford - Hills Playford - West Playford - West Central Port Adel. Enfield - East Port Adel. Enfield - Inner Salisbury - Central Salisbury - Inner North Salisbury - North-East Salisbury - South-East Salisbury Bal Tea Tree Gully - Central Tea Tree Gully - Hills Tea Tree Gully - North Tea Tree Gully - South Northern Sub-region Charles Sturt - Coastal Charles Sturt - Inner East Charles Sturt - Inner West Charles Sturt - North-East Port Adel. Enfield - Coast Port Adel. Enfield - Port West Torrens - East West Torrens - West Western Sub-region Adelaide Adelaide Hills - Central Adelaide Hills - Ranges Burnside - North-East Burnside - South-West Campbelltown - East Campbelltown - West Norw. P'ham St Ptrs - East Norw. P'ham St Ptrs - West Prospect Unley - East Unley - West

Port Adel. Enfield - Coast Port Adel. Enfield - Port West Torrens - East West Torrens - West Western Sub-region Adelaide Adelaide Hills - Central Adelaide Hills - Central Adelaide Hills - Ranges Burnside - North-East Burnside - South-West Campbelltown - East Campbelltown - West Norw. P'ham St Ptrs - East Norw. P'ham St Ptrs - West Prospect (Inley - East (Inley - West Walkerville Central East Sub-region CNAHS

0

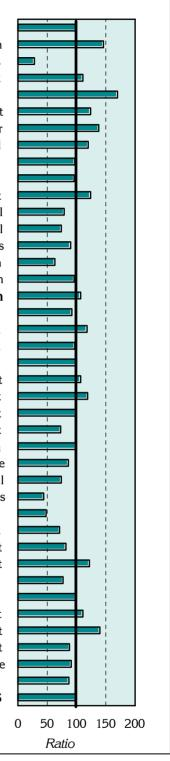
50 100 150 200

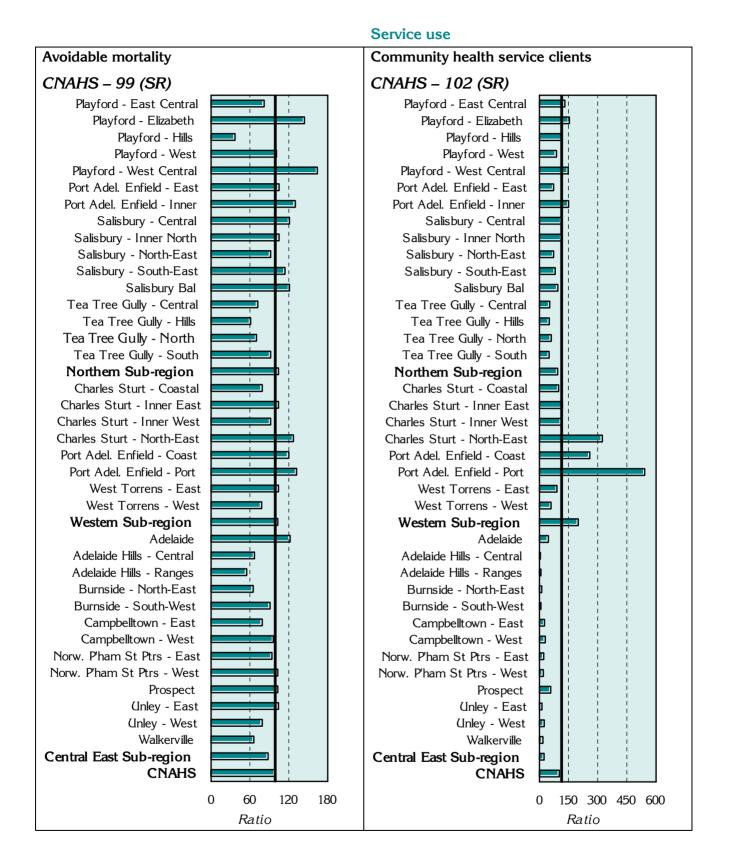
Ratio

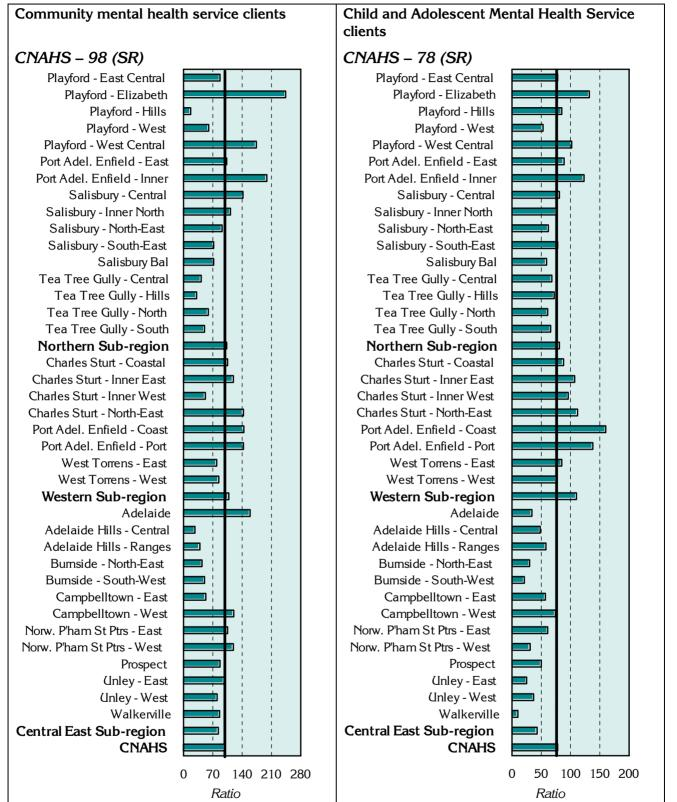
Premature death: females

CNAHS - 99 (SR)

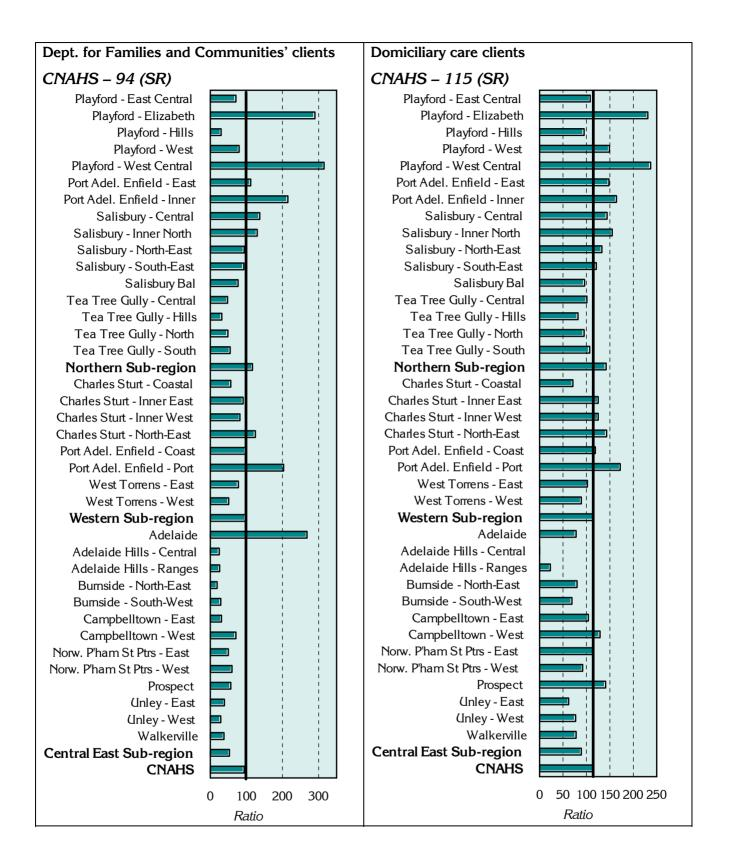
Playford - East Central Playford - Elizabeth Playford - Hills Playford - West Playford - West Central Port Adel. Enfield - East Port Adel. Enfield - Inner Salisbury - Central Salisbury - Inner North Salisbury - North-East Salisbury - South-East Salisbury Bal Tea Tree Gully - Central Tea Tree Gully - Hills Tea Tree Gully - North Tea Tree Gully - South Northern Sub-region Charles Sturt - Coastal Charles Sturt - Inner East Charles Sturt - Inner West Charles Sturt - North-East Port Adel. Enfield - Coast Port Adel. Enfield - Port West Torrens - East West Torrens - West Western Sub-region Adelaide Adelaide Hills - Central Adelaide Hills - Ranges Burnside - North-East Bumside - South-West Campbelltown - East Campbelltown - West Norw. P'ham St Ptrs - East Norw. P'ham St Ptrs - West Prospect Unley - East Unley - West Walkerville **Central East Sub-region** CNAHS

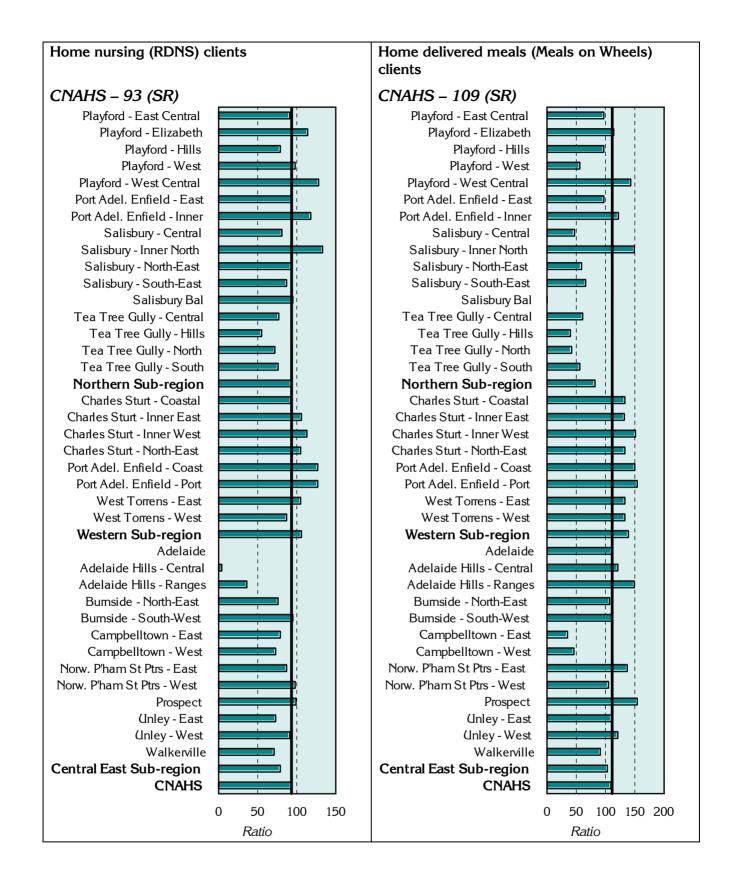


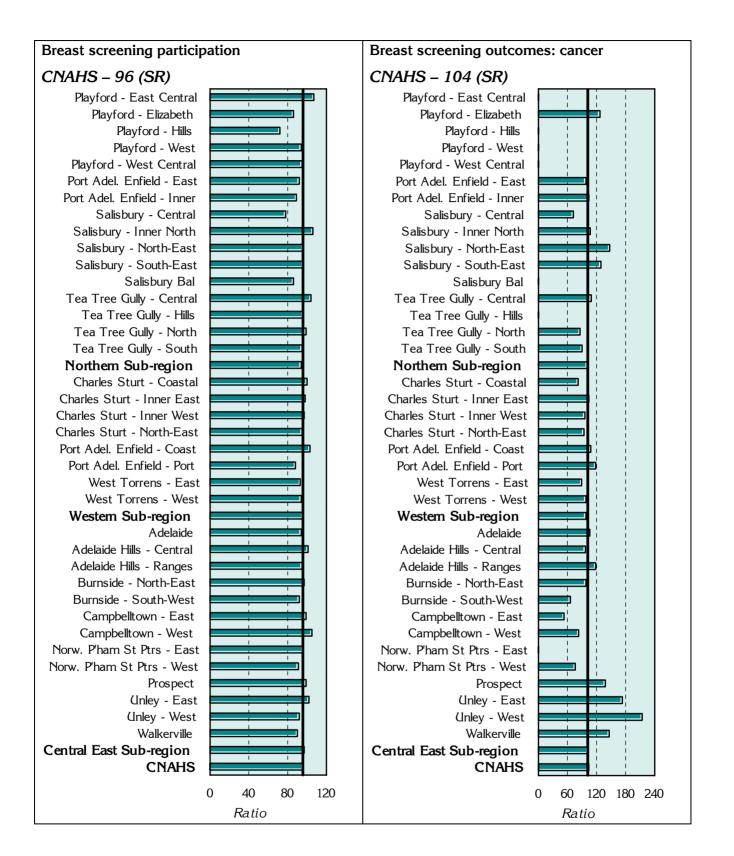


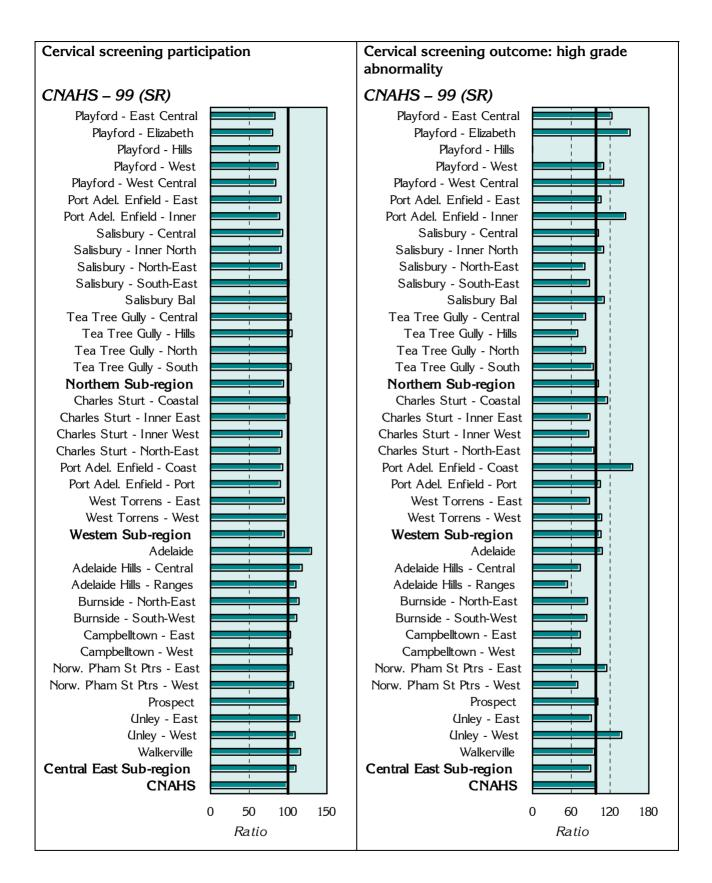


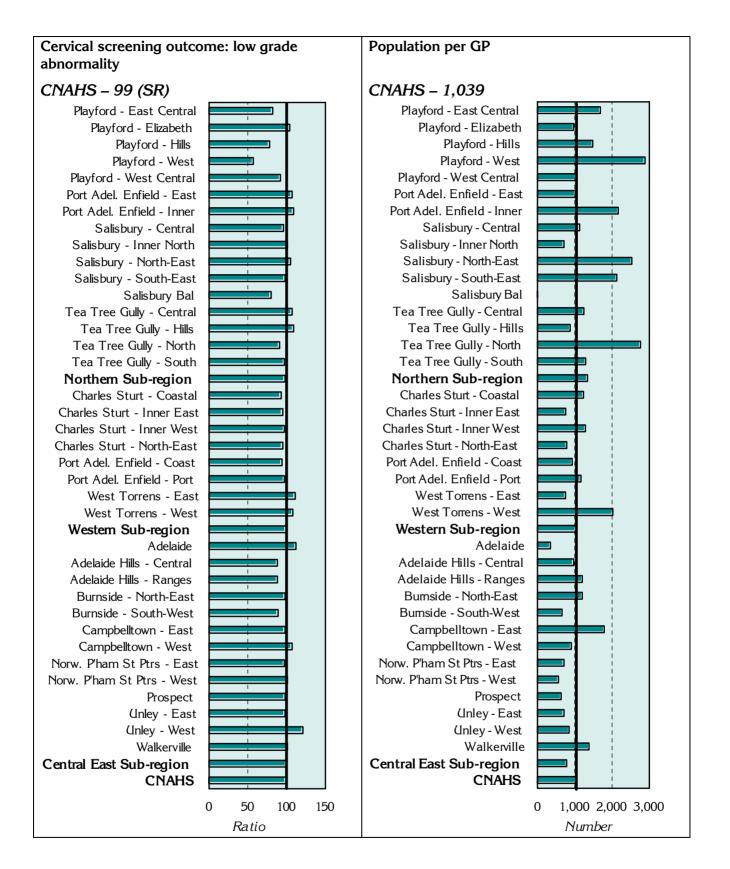
Service use







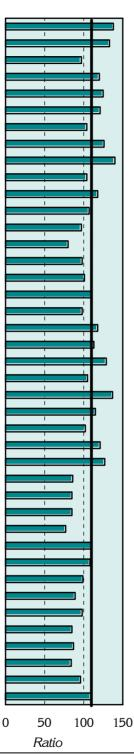




GP services to males

CNAHS - 109 (SR)

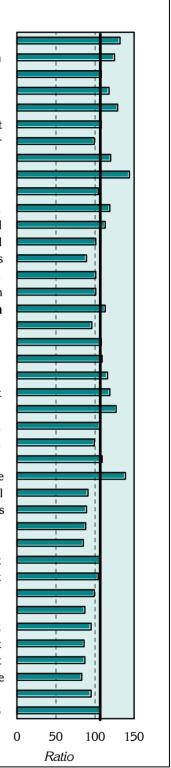
Playford - East Central Playford - Elizabeth Playford - Hills Playford - West Playford - West Central Port Adel. Enfield - East Port Adel. Enfield - Inner Salisbury - Central Salisbury - Inner North Salisbury - North-East Salisbury - South-East Salisbury Bal Tea Tree Gully - Central Tea Tree Gully - Hills Tea Tree Gully - North Tea Tree Gully - South Northern Sub-region Charles Sturt - Coastal Charles Sturt - Inner East Charles Sturt - Inner West Charles Sturt - North-East Port Adel. Enfield - Coast Port Adel. Enfield - Port West Torrens - East West Torrens - West Western Sub-region Adelaide Adelaide Hills - Central Adelaide Hills - Ranges Burnside - North-East Burnside - South-West Campbelltown - East Campbelltown - West Norw. P'ham St Ptrs - East Norw. P'ham St Ptrs - West Prospect Unley - East Unley - West Walkerville **Central East Sub-region CNAHS**

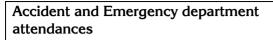


GP services to females

CNAHS - 107 (SR)

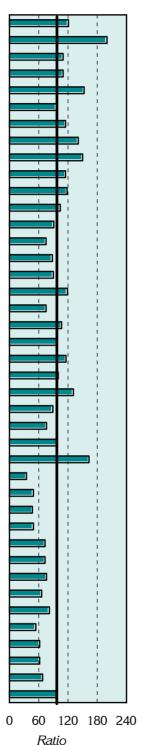
Playford - East Central Playford - Elizabeth Playford - Hills Playford - West Playford - West Central Port Adel. Enfield - East Port Adel. Enfield - Inner Salisbury - Central Salisbury - Inner North Salisbury - North-East Salisbury - South-East Salisbury Bal Tea Tree Gully - Central Tea Tree Gully - Hills Tea Tree Gully - North Tea Tree Gully - South Northern Sub-region Charles Sturt - Coastal Charles Sturt - Inner East Charles Sturt - Inner West Charles Sturt - North-East Port Adel. Enfield - Coast Port Adel. Enfield - Port West Torrens - East West Torrens - West Western Sub-region Adelaide Adelaide Hills - Central Adelaide Hills - Ranges Burnside - North-East Burnside - South-West Campbelltown - East Campbelltown - West Norw. P'ham St Ptrs - East Norw. P'ham St Ptrs - West Prospect Unley - East Unley - West Walkerville **Central East Sub-region CNAHS**





CNAHS - 98 (SR)

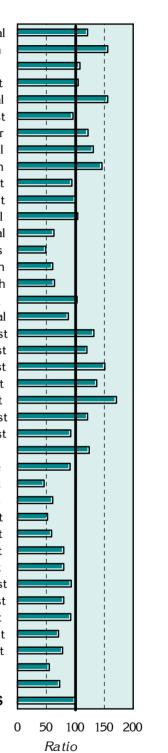
Playford - East Central Playford - Elizabeth Playford - Hills Playford - West Playford - West Central Port Adel. Enfield - East Port Adel. Enfield - Inner Salisbury - Central Salisbury - Inner North Salisbury - North-East Salisbury - South-East Salisbury Bal Tea Tree Gully - Central Tea Tree Gully - Hills Tea Tree Gully - North Tea Tree Gully - South Northern Sub-region Charles Sturt - Coastal Charles Sturt - Inner East Charles Sturt - Inner West Charles Sturt - North-East Port Adel. Enfield - Coast Port Adel. Enfield - Port West Torrens - East West Torrens - West Western Sub-region Adelaide Adelaide Hills - Central Adelaide Hills - Ranges Burnside - North-East Burnside - South-West Campbelltown - East Campbelltown - West Norw. P'ham St Ptrs - East Norw. P'ham St Ptrs - West Prospect Unley - East Unley - West Walkerville **Central East Sub-region CNAHS**

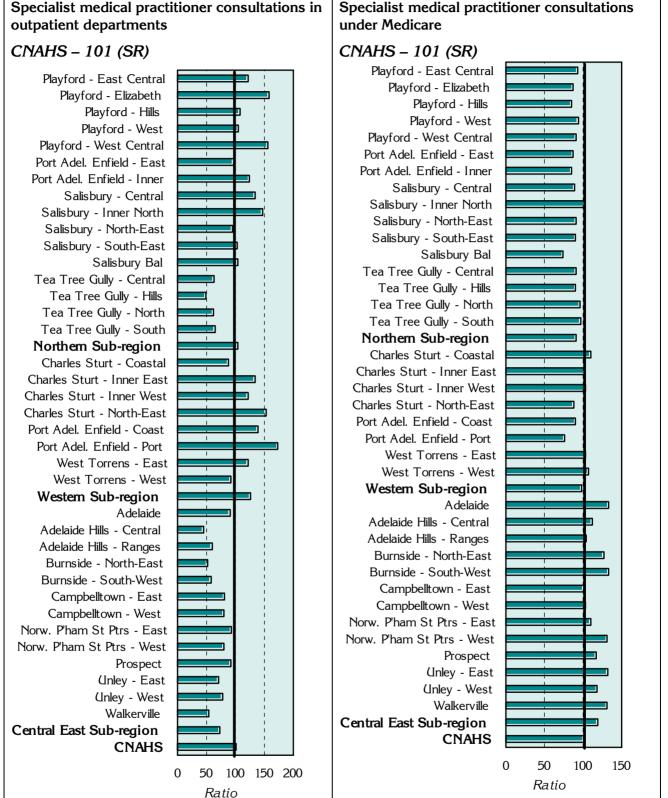


Outpatient department attendances

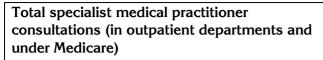
CNAHS - 100 (SR)

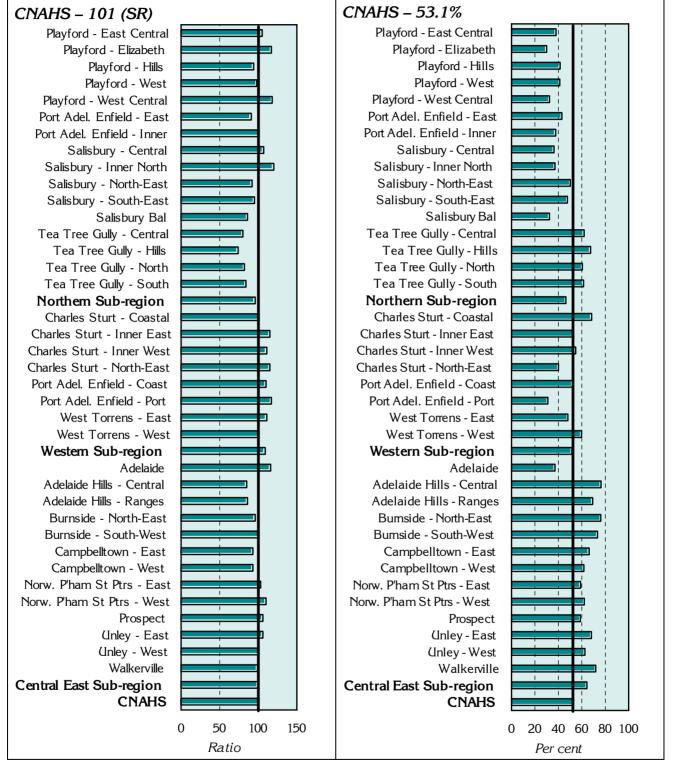
Playford - East Central Playford - Elizabeth Playford - Hills Playford - West Playford - West Central Port Adel. Enfield - East Port Adel. Enfield - Inner Salisbury - Central Salisbury - Inner North Salisbury - North-East Salisbury - South-East Salisbury Bal Tea Tree Gully - Central Tea Tree Gully - Hills Tea Tree Gully - North Tea Tree Gully - South Northern Sub-region Charles Sturt - Coastal Charles Sturt - Inner East Charles Sturt - Inner West Charles Sturt - North-East Port Adel. Enfield - Coast Port Adel. Enfield - Port West Torrens - East West Torrens - West Western Sub-region Adelaide Adelaide Hills - Central Adelaide Hills - Ranaes Burnside - North-East Burnside - South-West Campbelltown - East Campbelltown - West Norw. P'ham St Ptrs - East Norw. P'ham St Ptrs - West Prospect Unley - East Unley - West Walkerville Central East Sub-region CNAHS



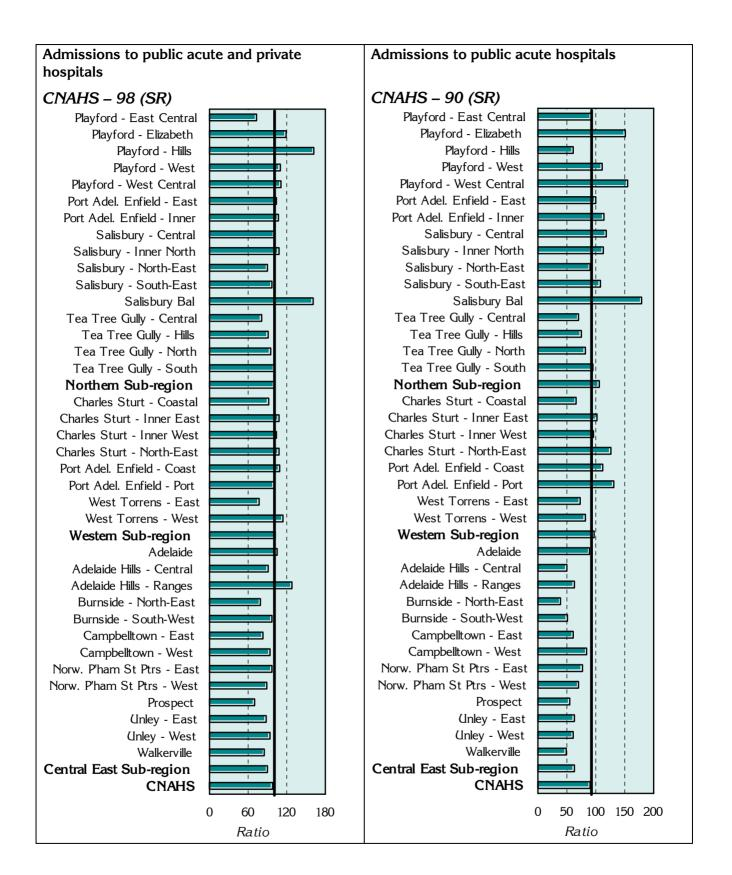


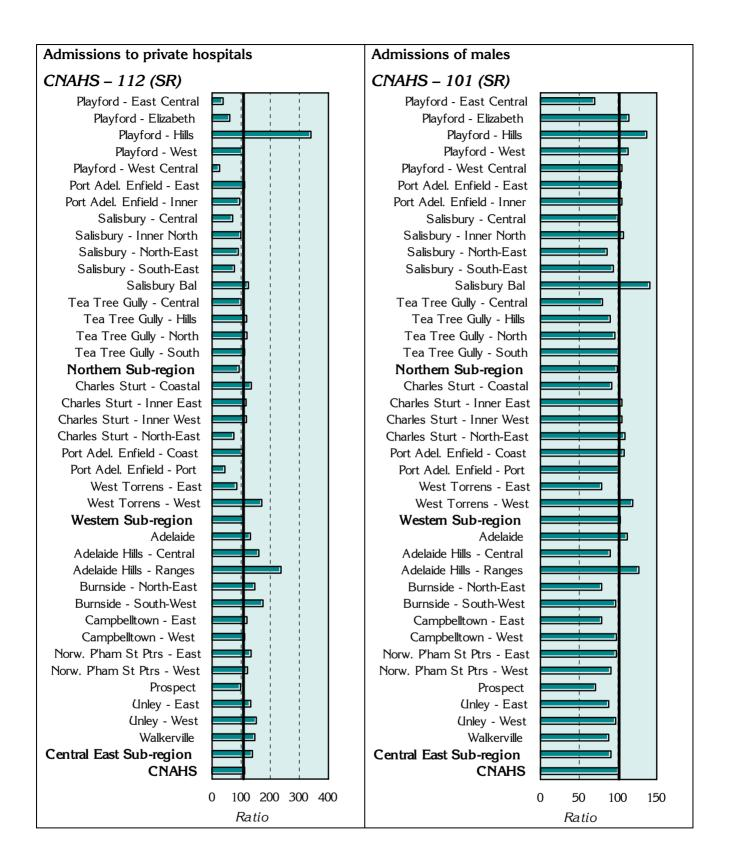
Specialist medical practitioner consultations in

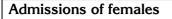


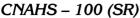



Private health insurance: hospital cover



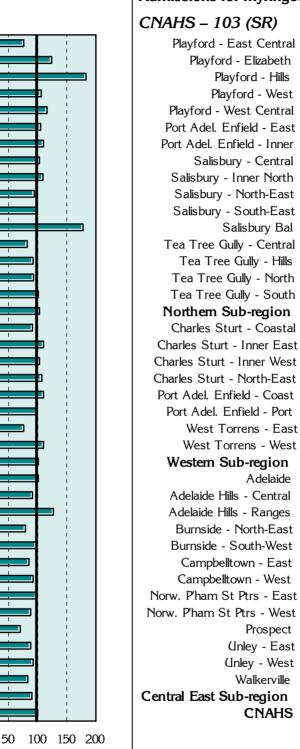






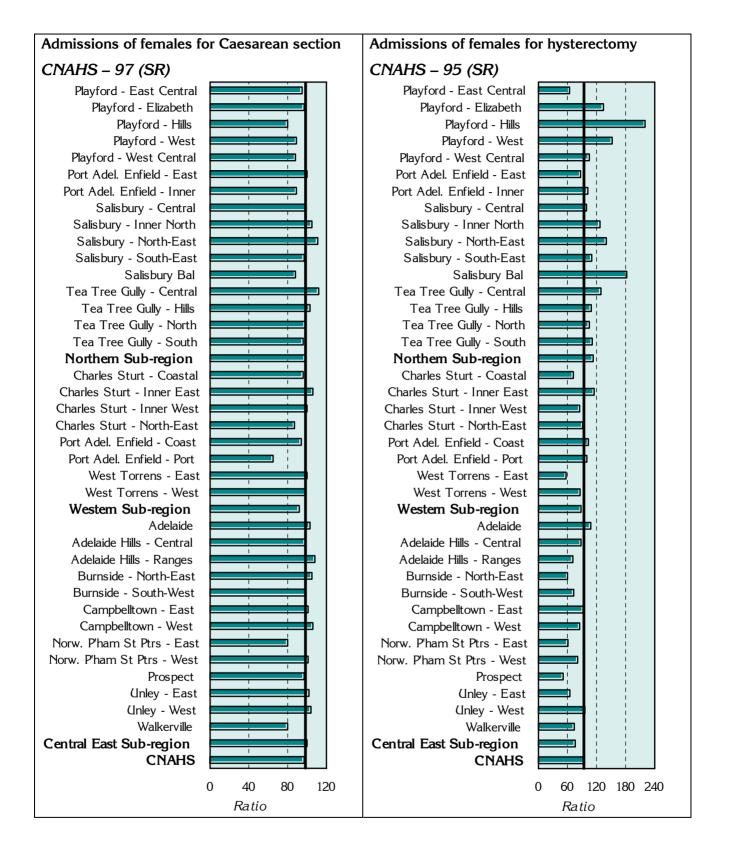


Ratio



Admissions for myringotomy

Charles Sturt - Inner East West Torrens - East 100 200 300 400 0 Ratio



Hospital booking lists: people waiting for more than six months

CNAHS - 115 (SR)

Playford - East Central Playford - Elizabeth Playford - Hills Playford - West Playford - West Central Port Adel. Enfield - East Port Adel. Enfield - Inner Salisbury - Central Salisbury - Inner North Salisbury - North-East Salisbury - South-East Salisbury Bal Tea Tree Gully - Central Tea Tree Gully - Hills Tea Tree Gully - North Tea Tree Gully - South Northern Sub-region Charles Sturt - Coastal Charles Sturt - Inner East Charles Sturt - Inner West Charles Sturt - North-East Port Adel. Enfield - Coast Port Adel. Enfield - Port West Torrens - East West Torrens - West Western Sub-region Adelaide Adelaide Hills - Central Adelaide Hills - Ranges Burnside - North-East Burnside - South-West Campbelltown - East Campbelltown - West Norw. P'ham St Ptrs - East Norw. P'ham St Ptrs - West Prospect Unley - East Unley - West Walkerville Central East Sub-region CNAHS 0

